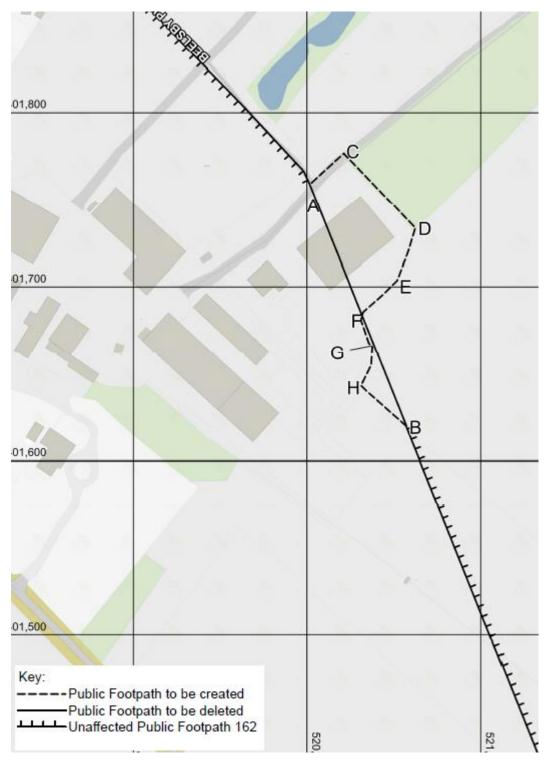
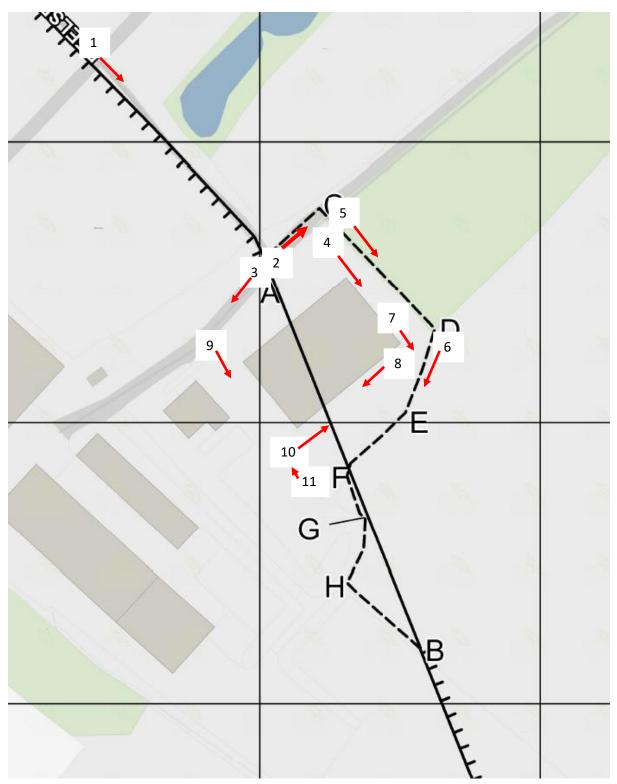
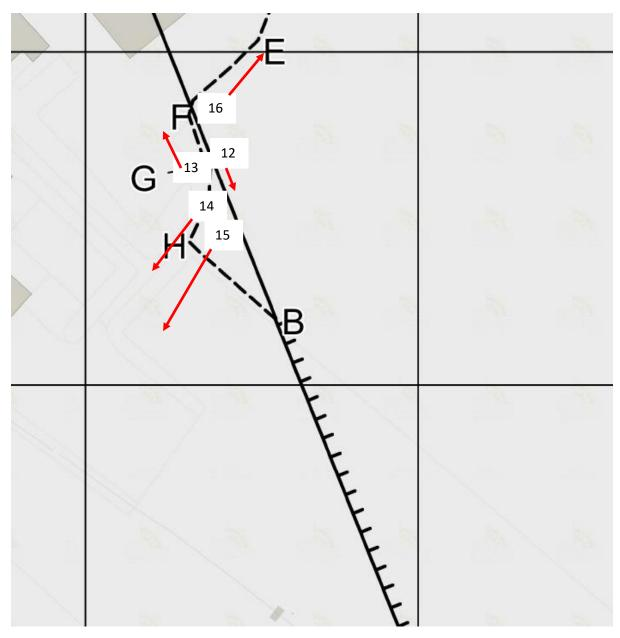
BEELSBY PUBLIC FOOTPATH 162, PROPOSED DIVERSION PHOTOS

The Order is to divert the path away from the large farm barn and busy yard. Currently the Definitive Map shows the Public Footpath running through the large barn previously there was two large chicken sheds at this location. It is unclear why the definitive map was drawn with the Public Footpath in this location.



Location of photos (part 1)





Location of photos (part 2) around the southern area of the farm yard.















